

Environmental Resources Research (ERR)



Print ISSN: 2783-4832 Online ISSN: 2783-4670

Delineating suitable sites for plantation of *Nitraria schoberi* in winter rangelands of Golestan Province, Iran

Vahid Aranian¹, Hamid Niknahad-Gharmakher^{2*}, Chooghi Bairam Komaki³, Hossein Kazemi⁴

- ¹M.Sc., Department of Rangeland Management, Faculty of Rangeland and Watershed Management, Gorgan University of Agricultural Sciences and Natural Resources, Gorgan, Iran
- ²Assistant Professor, Department of Rangeland Management, Faculty of Rangeland and Watershed Management, Gorgan University of Agricultural Sciences and Natural Resources, Gorgan, Iran
- ³Assistant Professor, Department of Desert District Management, Faculty of Rangeland and Watershed Management, Gorgan University of Agricultural Sciences and Natural Resources, Gorgan, Iran
- ³Associate Professor, Department of Agronomy, Faculty of Plant productions, Gorgan University of Agricultural Sciences and Natural Resources, Gorgan, Iran

Article Info

Article type:

Research Article

Article history:

Received: April 2021 Accepted: December 2021

Corresponding author:

niknahad@gau.ac.ir

Keywords:

Locating
Nitraria schoberi
Classic logic
Fuzzy logic
Rangeland rehabilitation

Abstract

Rangeland improvement and restoration increases the quantity and quality of forage production and optimizes the amount of livestock products. Land suitability assessment is an activity towards selection of the best sites for a specific plant species plantation. Application of optimal methods for accurately locating places for rangeland plantation, considering rangeland potential and characteristics, leads to long-term sustainable economic benefits. Nitraria schoberi is a drought-resistant species that is important in stabilizing of sandy soils and soil erosion control. Finding appropriate plantation sites for this species can play important role in the improvement of degraded-winter rangelands. In this research, the geographic information system and two methods of classic and fuzzy logic were used to locate areas suitable for this plant. According to the ecological requirements of N. schoberi, the layers for the classic method were grouped into two suitable and not suitable categories but for the fuzzy method we defined four classes for the layers including not-suitable, moderately suitable, suitable and highly suitable. Then, by combining the classifieds layers, the final maps were obtained using Boolean and fuzzy logic method. The results demonstrated that low precipitation, as well as, high salinity and temperature are the most limiting factors that must be considered in N. schoberi plantation projects. We found that the fuzzy logic gives better and more accurate results than the classic method, so it is recommended for selecting suitable areas for rangeland species plantation.

Cite this article: Hassan Malvandi, Somaye Azimi, Mina Sarvary Korojdeh. 2022. Mercury concentration in *Rutilus rutilus* from the Caspian Sea and assessment of health risks. *Environmental Resources Research*, 10 (2), 183-194.



© The Author(s). DOI: 10.22069/IJERR.2022.6299 Publisher: Gorgan University of Agricultural Sciences and Natural Resources

Introduction

Rangelands in the arid and semi-arid regions of Iran are under pressure from frequent degradations, extreme climate conditions, drought events, weak community participation and the lack of

clear land ownership principles which have affected trend and condition of rangeland ecosystems (Niknahad Gharmakher and Sharifiyan Bahraman, 2017; Azimi et al., 2020).

Considering the high rate desertification in dry lands, the revegetation of rangelands provides a tool to restore the degraded lands as well as increase their productivity (Yirdaw et al., 2017). The use of suitable species, considering their ecological requirements and biological tolerance, has importance in the successful achievement of re-vegetation projects. Because of the biological potential of shrub species, they are considered as suitable plants in rangeland improvement projects particularly in areas with harsh conditions like the dry lands of the Middle East and Iran (Niknahad Gharmakher and Sharifiyan Bahraman, 2017). So, it is essential to select the suitable species and zones for rehabilitation of the degraded lands.

Due to rapidly increasing degradation of natural resources and desertification, it is crucial to adopt new techniques for management of natural resources (Mahdavi et al., 2017). Using Geographic Information System (GIS) help users to improve the decision-making processes.

There are several approaches to assess land suitability (Nasrollahi et al., 2017). Kazemi (2013) applied the Boolean method to evaluate the croplands in Gorgan Township, Iran in search of the best location for cultivation of hulless barley (Hordeum vulgare). Implementation of fuzzy logic and Boolean methods to identify the suitable sites for a pressurized irrigation system in the Kerman plain, Iran; demonstrated the suitability of the methods for recognition of the the suitable zones (Neshat, 2014). Riad et al., (2011) applied the weighted linear combination and Boolean logic methods to determinate the best groundwater artificial recharge locations in the Sadat industrial City, Egypt. The output of both methods suggested mostly the northern parts of the city for groundwater recharge as the suitable areas; however, the suitability map of the weighted linear combination was more accurate than the Boolean logic. Jamshidifard (2014)Mahdavi and determined the potential habitats of two rangeland species (Salsola rigidia and Agropyron trichophorum) in semi-desert area of Qasre-Shirin based on soil factors using GIS.

Studying Ferula assa-foetida L. in northeastern Iran using the maximum entropy model indicated that the used model had good accuracy and factors including land unit components, seasonal temperature, geological formation, dominant slope, elevation and daily average temperature are important as the potential habitat of this species (Momeni Damaneh et al., 2021). Land suitability classification for development of Glycyrrhiza glabra using ANP Fuzzy model by Alikhah Asl et al., (2020) demonstrated that altitude, slope, soil depth and soil fertility factors are the important lavers respectively. most Modelling spatial distribution of Limonium iranicum and Aeluropus littoralis species using logistic regression method showed that the most important variables in the L. iranicum habitat were lime and silt in the second depth in addition to sand of the first depth. The most important factors in the A. littoralis habitat were lime of the first depth and elevation.

Matinkhah et al. (2016) used Fuzzy method for site selection of *Haloxylon ammodendron* plantation based on soil factors. The results demonstrated that the coefficient of determination for the observed canopy cover percentage plotted against the predicted suitability values is higher than 98%, indicating the fuzzy decision-making approach is a powerful tool in site selection for this species.

As a result of over grazing, little rainfall and high evaporation, the winter rangelands of Golestan Province are ecologically fragile and rehabilitation of vegetation cover in the area is vital (Niknahad Gharmakher et al., 2015). N. schoberi is a plant belonging perennial to Zygophyllaceae family, and is endemic to the central, northeast, and northwest of Iran. It mostly grows on sandy deserts, and is broadly found in the clayey and saline arid lands (Ahkani, 2002), it has a high utility and importance in rehabilitation of the degraded dry lands. N.schoberi provides a fairly high quality forage (Ehsani et al., 2020). Our main objective was to determin optimal zones for N. schoberi plantation in

the winter rangelands of Golestan Province, Iran using Boolean and Fuzzy methods.

Materials and methods Study area

Golestan Province is one of the main agricultural areas in Iran where the northern part with poor condition is used as winter rangeland. The climate is arid to semi-arid with mean annual precipitation of 250 to 418 mm, falling mainly in the autumn and winter. Its topography is flat in the west and center to hilly in the east. The altitude ranges from -25 in the west to 620 m above sea level in the east (Niknahad Gharmakher et al., 2015 and Niknahad Gharmakher et al., 2017).

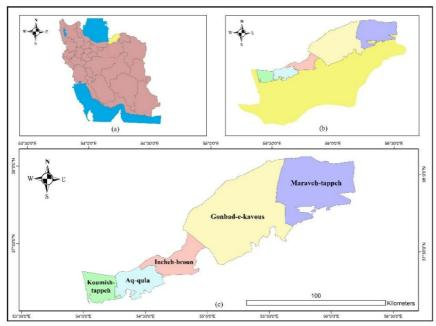


Figure 1. Location of rangelands in Iran and Golestan Province

Boolean Logic

For Boolean logic method, once all the needed thematic layers have been prepared, they are reclassified into one and zero showing true or false values for each land unit, specifying whether it is satisfactory or unsatisfactory, respectively (Bhowmick et al., 2014). Then the layers are combined using OR or AND logics.

Fuzzy Logic

In fuzzy logic method, each region is assigned a membership between 0-1, or 0 – 255 that represent the degree of suitability of that area. This means that each area with a higher membership value is more suitable (Rastgar et al., 2015). Since land capability for any particular land use vary at each location and follows a certain range; therefore, we can show these changes with fuzzy functions. The main idea here is to

standardize layers and results into maps with nor sharp boundaries (Hansen, 2005).

Parameters used in the suitability analysis

determinate land suitability N.schoberi plantation, environmental criteria such as topographic conditions, soil properties and climate characteristics were studied (Table 1). A digital elevation model (DEM) with a 30m × 30m spatial resolution was downloaded from "The Advanced Land Observing Satellite (ALOS)" website and used to calculate the slope of the study area. The soil properties including salinity, acidity, and texture were also obtained from rangeland management planning booklets of the natural resources' office of Golestan Province and were verified through soil sample points in field work. The interpolation method for the soil properties was radial basis

interpolation (RBF) method. The rainfall and temperature data from 1979 to 2016 were acquired from 32 weather stations in Golestan Province; they are also

interpolated through the inverse distance weighted (IDW) method. All the data were converted to 100m spatial resolution.

Table 1. The important criteria in the land suitability of *N.schoberi**

Features	Appropriate classes (value: 1)	Inappropriate clases (value: 0)
Precipitation (mm)	100 − 350 and 350<	< 100
Average temperature (°C)	12.5 - 18.5	< 12.5 and 18.6<
Slope (%)	< 20	20 <
$EC(dS.m^{-1})$	< 20	20 <
pН	7-9	<7 and >9
Soil texture	Loamy-sandy / Sandy / Silty-clay / Clay-loam	Clay

^{*}Baghestani Meybodi, 1996; Naseri et al, 2011; Momeni Damane and Panahi, 2015; Azarnivand, and Zare Chahouki, 2012

Table 2. Fuzzy function used for each parameter

Parameters	Fuzzy function type	Function formula	Function shape
Precipitation	Linear increase	$x \le a \to 0$ $a < x \le b \to \frac{(x-a)}{(b-a)}$ $x > b \to 1$	1.0 Letzy membership 0.5 a b
EC Slope	Linear decrease	$x \le b \to 1$ $b < x \le c \to \frac{(c-x)}{(c-b)}$ $x > c \to 0$	Luzzy membership 0.0 p
Temperature pH Soil texture	Triangular	$x \le a \to 0$ $a < x \le b \to \frac{(x-a)}{(b-a)}$ $b < x \le c \to \frac{(c-x)}{(c-b)}$ $x > c \to 0$	LOZIA memperspip 0.5 0.0 a b c

Land suitability analysis for N. schoberi plantation using Boolean Logic

The environmental requirements of *N.schoberi* were recognized through scientific literature review and local expert's opinion; based on questionnaires. The requirements were classified into two appropriate and inappropriate categories. Accordingly, in the next step, based on

Boolean logic and the environmental requirements of *N.schoberi*, each of the layers were classified into appropriate (value: 1) and inappropriate (value: 0). Finally, the suitability map of *N.schoberi* was calculated through the overlay of the main effective factors.

Land suitability analysis for *N. schoberi* plantation using Fuzzy Logic

Depending on the environmental requirements of N.schoberi, the degree of fuzzy membership (between 0-1) was determined, and then the formula and its fuzzy diagram were generated using Excel software. In the next step, a fuzzy formula was executed for each layer using the Con tool in ArcMap_{10.5} software, so fuzzy layers including precipitation, average temperature, slope, EC, pH and soil texture for N.schoberi were prepared. Finally, to assess the land suitability, the layers were combined using the Raster Calculator tool and the final map was generated in four classes: not suitable, moderately suitable, suitable and highly suitable. The fuzzy function for each parameter is presented in Table 2. Finally, the output data were analyzed using FreeViz method (Demsar et al., 2007).

Results and discussion

Based on the Boolean logic, precipitation in the studied winter rangelands is suitable for N.schoberi plantation, while the results obtained using Fuzzy logic demonstrated that Aq-qala, Incheboroun and most parts of Gonbad-ekavous rangelands were moderately suitable (Figure 2).

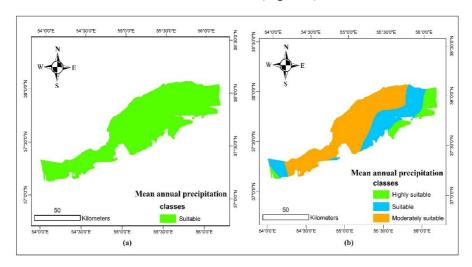


Figure 2. Land classification based on the mean annual precipitation using Boolean (a) and Fuzzy logic (b)

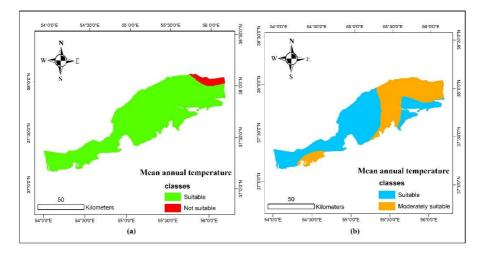


Figure 3. Land classification based on the mean annual temperature using Boolean (a) and Fuzzy logic (b)

According to the results (Figure 3) and based on the Boolean logic, the mean annual temperature in the studied winter rangelands (except for a small part of Maraveh- tappeh rangelands) is suitable for *N.schoberi* plantation, while the results obtained using Fuzzy logic

revealed that the studied winter rangelands are recognized as suitable and moderately suitable classes (Figure 3). It is well-known that precipitation and temperature are the most effective factors in plant growth process.

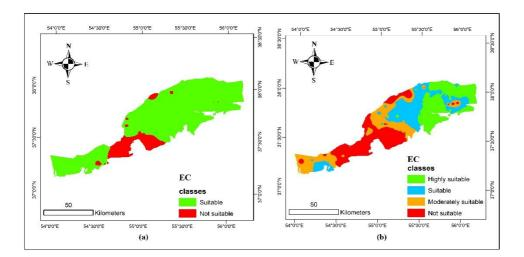


Figure 4. Land classification based on soil salinity using Boolean (a) and Fuzzy logic (b)

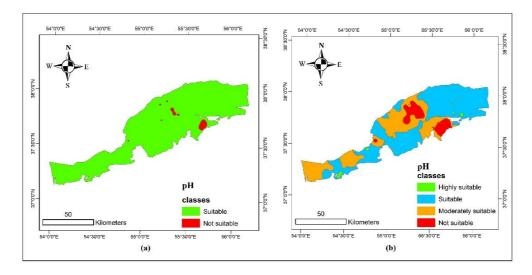


Figure 5. Land classification based on soil pH using Boolean (a) and Fuzzy logic (b)

The Boolean logic results using soil salinity in Figure 4 demonstrated that Inche-broun rangeland and small parts of Gonbad-e-kayous Aq-qala and rangelands suitable are for not N.schoberi plantation. The studied rangelands were classified into four classes, and as such Maraveh-tappeh

rangeland was found to be suitable and highly suitable, while, other winter rangelands were classified as moderately suitable and not suitable classes.

Based on soil pH and using Boolean logic, nearly all of the studied rangelands fell in the suitable class for *N.schoberi* plantation (Figure 5). The results

revealed that using Fuzzy logic, Maraveh-tappeh rangeland was classified as highly suitable but nearly all of Koumish-tappeh rangelands, as well as western parts of Gonbad-e-kavous rangelands were found to be moderately suitable or not suitable at all.

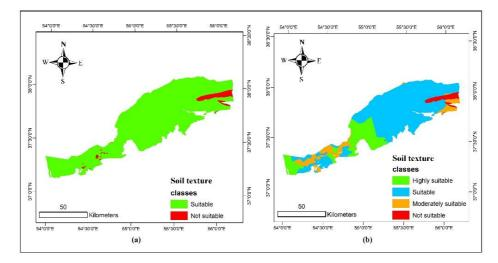


Figure 6. Land classification based on soil texture using Boolean (a) and Fuzzy logic (b)

Based on Boolean logic, soil texture was not a limiting factor in land classification for *N.schoberi* plantation (Figure 6).

However, using the fuzzy logic, the studied winter rangelands were classified from not suitable to highly suitable class.

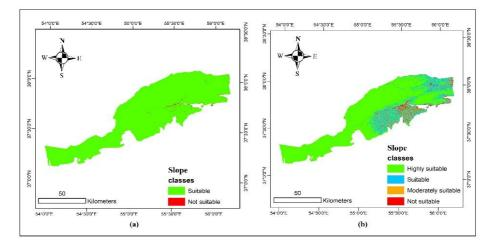


Figure 7. Land classification based on the land slope using Boolean (a) and Fuzzy logic (b)

According to the output of Boolean logic in Figure 7, slope was not a limiting factor for *N.schoberi* plantation in the winter rangeland. The output of Fuzzy logic revealed that western part of Maravehtappeh rangelands in addition to the southwestern parts of Gonbad-e-kavous rangelands have high variability in land suitability class for *N.schoberi* plantation. Other parts of the studied rangelands were

classified as highly suitable for *N.schoberi* plantation.

Suitable area for N.schoberi plantation using Boolean logic

The relatively large extent of the study area (5323.78 km²) was classified in suitable class for *N.schoberi* plantation using Boolean logic (Figure 8 and Table 3).

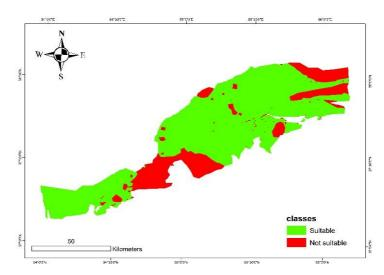


Figure 8. Suitable area for *N. schoberi* plantation using Boolean logic

The results obtained using Boolean logic demonstrated that soil salinity is the main

limiting factor for *N.schoberi* plantation in the studied area.

Table 3. Suitable and not suitable areas in terms of environmental factors for *N.schoberi* plantation (Boolean Logic)

Environmental factors	Suitable area (km2)	Not suitable area (km²)
Precipitation (mm)	6772.85	-
Temperature (°C)	6521.67	251.18
EC	5935.06	837.79
pH	6676.4	96.45
Texture	6524.21	248.59
Slope	6748.52	24.205
Final layer of feasibility	5323.78	1448.78

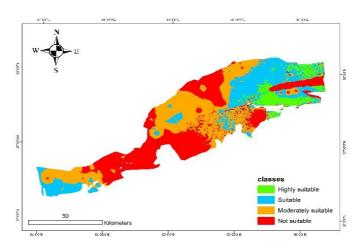


Figure 9. The suitability of studied area for N. schoberi plantation using Fuzzy logic

Suitable area for *N. schoberi* plantation using Fuzzy logic

The suitability classes of winter rangelands in the study area for *N.schoberi* plantation using Fuzzy logic is shown in Figure 9 and Table 5. The smallest class belonged to the highly suitable areas (562 km²) and the

largest one belonged to the not suitable class (2343 km²).

The results in Figure 9 demonstrate that among the studied winter rangelands, Maraveh-tappeh rangelands have high proportion of suitable or highly suitable rangelands for *N.schoberi* plantation.

4603

1164

1563

1292

5135

562

Texture

Final layer

Slope

Fuzzy Logic				
F : (16.4	Not suitable	Modertely suitable	Suitable	Highly
Environmental factors	(km^2)	(km^2)	(km^2)	Suitable (km ²)
Precipitation (mm)	-	4036	1964	774
Temperature (°C)	-	2759	4014	-
EC	1774	1527	1694	1777
На	531	2231	3956	55

646

357

2305

232

116

2343

Table 4. Suitable and not suitable areas in terms of environmental factors for *N. schoberi* plantation using Fuzzy Logic

Mean annual temperature Sout texture P.C. P.C. P.C. SARCH S. A. S.	Helphy suitable Onderstory suitable Onderstory suitable Onderstory suitable Onderstory suitable
---	---

Figure 10. FreeViz analysis for *N. schoberi* plantation using Boolean logic (left) and Fuzzy logic (right)

The results of FreeViz analysis (Fig. 10), using Boolean logic, demonstrated that high soil salinity, soil texture and mean annual temperature have significantly negative impacts on *N.schoberi* plantation in the study area. However, using Fuzzy logic results we found significant negative effects of mean annual precipitation, soil salinity and mean annual temperature on the habitat of this plant species. It was also found that the fuzzy logic gives us better and more accurate results than the Boolean logic method (Alami et al., 2014).

The results demonstrated that a large part of the study area is suitable for *N.schoberi* plantation which is due to the high resistance of this species to the severe environmental conditions, so it can be used in combination with native (Niknahad Gharmakher et al., 2015) or introduced species (Ahmadi-Beni et al., 2016), particularly in rangelands rehabilitation projects.

Conclusion

Soil properties except its texture, play the most effective role in suitability of *N.schoberi* plantation area. However; mean temperature and precipitation are also somewhat effective. The use of water harvesting techniques and soil conditioners in winter rangeland planting projects using *N. schoberi* are suggested. The findings of the present study can help rangeland managers and planners in the process of decision-making, so we recommend using the results of this research in rangeland improvement operations.

Funding

The data for this article were extracted from Vahid Aranian's dissertation and did not receive any specific grant from funding agencies in the public, commercial, or not-for-profit sectors.

References

Ahmadi Beni, M., Niknahad Gharmakher, H., Maramaei, M., and Azimi, M. 2016. Effects of planting Vetiver grass (*Chrysopogon zizanioides*) on some soil physico-chemical characteristics (A case study: Kechik station, Maraveh tapeh, Northen Iran). Journal of Rangeland. 9(3), 268-280.

- Akhani, H. 2002. Notes on the flora if Iran: 1. Asparagus (Asparagaceae) and Nitraria (Zygophyllaceae). Edinburgh Journal of Botany. 59(2), 295-302.
- Alami, A., Eslami, A., and Hashemi, S. 2014. The Query of Suitable Areas for plantation and development of *Taxus baccata* L. Species by Using GIS in Northern Iran. Anais da Academia Brasileira de Ciências. 3, 1497-1505.
- Alikhah Asl, M., Moameri, M., Naseri. D., and Meftahi, Sh. 2020. Land suitability classification for development of Glycyrrhiza glabra using ANP Fuzzy model. Journal of Rangeland, 14 (3), 500-511.
- Arrekhi, A., Niknahad Gharmakher, H., Bachinger, J., Bloch, R., and Hufnagel, J. 2021. Forage Quality of *Salsola turcomanica* (Litv) in Semi-arid Region of Gomishan, Golestan Province, Iran. Journal of Rangeland Sciences. 11 (1), 74-86.
- Arrekhi, A., Niknahad Gharmakher, H., Bachinger, J., and Bloch, R. 2020. Treatments for Optimization of *Salsola turcomanica* (Litv) Seed Germination and Effects of Different Drought and Salinity Levels. Journal of Rangeland Sciences. 10 (3), 302-315
- Azarnivand, H., and Zare Chahouki, M.A. 2012. Range improvement. Tehran University Publishers. 254pp.
- Azimi, M., Barzali, M., Abdolhosseini, M., and Lotfi, A. 2020. Examining the impact of rangeland condition on water conservation by using an integrated modelling approach. Land Degradation and Development. 32(13), 3711-3719.
- Baghestani Meybodi, N. 1996. Botanical profile and some ecological needs of *N. schoberi*. Forest and Range Journal. 32, 32-39.
- Bonham-Carter, G.F. 1994. Geographic information systems for geoscientists-modelling with GIS. Pergamon Press, New York.
- Demsar, J., Leban, G., and Zupan, B. 2007. Free Viz An intelligent multivariate visualization approach to explorative analysis of biomedical data. The Journal of Biomedical Informatics. 40, 661–671.
- Ehsani, S.M., Niknahad-Gharmakher, H., Motamedi, J., Akbarlou, M., and Sheidai, E. 2020. Effect of Wheat Straw Biochar and Lignite on Nutritional Value of *Nitraria schoberi* and *Astragalus podolobus* in Greenhouse Condition. Journal of Rangeland Sciences. 11(1), 44-53
- Franklin, J. 1995. Predictive Vegetation Mapping: Geographic Modelling of Biospatial Patterns in Relation to Environmental Gradients. Progress in Physical Geography. 19(4), 474-499.
- Hansen, H.S. 2005. GIS-based multi-criteria analysis of wind farm development. Proceedings of the 10th Scandinavian Research Conference on Geographical Information Science, 75-87.
- Kazemi, H. 2013. Agroecological zoning of Gorgan Agricultural lands for hulless barley cropping base on Boolean logic. Journal of Crop Production. 6(4), 165-185.
- Mahdavi, A., and Jamshidifard, M. 2014. Determination of potential habitat of two rangeland species in semi-desert area using GIS (Case study: watershed of Kolahderaz, Qaser-e-Shirin, Iran). Journal of Rangeland Sciences. 4(2), 118-128.
- Mahdavi, A., Ghasemi, M., and Jafarzade, A. 2017. Determination of suitable areas for reforestation and afforestation with indigenous species. Caspian Journal of Environmental Sciences. 15(1), 29-46.
- Matinkhah, S.H., Taabe, M., Raoofi, M., and Matinkhah, S.M. 2016. Site selection for *Haloxylon ammodendron* plantation based on soil factors. Arid Land Research Management. 30(3), 304-3019.
- Momeni Damaneh, J., Esmaeilpour, Y., Gholami, H., and Farash, A. 2021. Properly predict the growth of *Ferula assa-foetida* L. in northeastern Iran using the maximum entropy model. Iranian Journal of Range and Desert Research. 28 (3), 501-510.
- Momeni Damane, J., and Panahi, F. 2015. The Biochemical Characterization of Alkaline Water Under Stress on Plant *Nitraria Schoberi*. Journal of Renew Natural Resources. 3, 63-71.
- Naseri, H.R., Jafari, M., Sadeqi, A., Mohammadzade Khani, H., and Safariha, M. 2011. Effect of Salinity on Germination and Growth of N. schoberi. Journal of Rangeland. 1, 81-90.

- Nasrollahi, N., Kazemi, H., Kamkar, B. 2017. Feasibility of ley-farming system performance in a semi-arid region using spatial analysis. Ecological Indicator. 72, 239–248.
- Nesht, A. 2014. Comparison of site selection of suitable lands for performance of pressurized irrigation by geography information system in Kerman plain, South- Est of Iran. African Journal of Agricultural Research. 9(25), 1961-1969.
- Niknahad Gharmakher, H., Mohammadi Gonbadi, A., Komaki, Ch.B., and Honardoust, F. 2015. Determination of Suitable Lands for Sowing Alkaligrass *Puccinellia distans* (Case Study: Agh-Ghala Rangelands, Golestan Province, Iran). Journal of Rangeland Sciences. 5 (1), 1-8.
- Niknahad Gharmakher, H., Sheidai-karkaj, E., and Jafari, I. 2017. Effects of Exclosure on Soil Properties in Winter Rangelands in Golestan Province, Iran. Journal of Rangel Sciences. 7(1), 55–66.
- Niknahad Gharmakher, H., and Sharifiyan Bahraman, A. 2017. The Impacts of Atriplex Plantation from the Viewpoint of Stockholders. Environment Research. 5(1), 89–99.
- Rastgar, M.H., Karimi, S., Balist, J., and Noraisefat, I. 2015. Ecological Capability Evaluation to Determine Suitable Areas for Agriculture Using Fuzzy Logic and AHP Technique in GIS (Case study, Divandarreh city). American-Eurasian Journal of Sustainable Agriculture. 9(8), 35-43.
- Riad, P., Billib, M., Hassan, A.A., Abdel Salam, M., Nour El Din, M. 2011. Application of the overlay weighted model and Boolean logic to determine the best locations for artificial recharge of groundwater. Journal of Urban and Environmental Engineering. 5(2), 57-66.
- Yirdaw, E., Tigabu, M., and Monge, A. 2017. Rehabilitation of degraded dryland ecosystems review. Silva Fenn. 51(1), 1-32.
- Zare Chahouki, M.A., Jafari, A.A., and Sefidi, K. 2019. Modelling spatial distribution of *Limonium iranicum* and *Aeluropus littoralis* species by logistic regression method: a case study of Meighan playa rangelands. Journal of Rangeland, 13 (4), 560-570.